HIGHWAYS AND TRANSPORT

VISION

A parish with safe, convenient and sustainable roads, pavements and cycleways for vehicles, cyclists and pedestrians

STAGE 1 RESULTS

The survey shows widespread support for the 20mph speed limit, almost everyone using a Mussel Card and a majority view that existing transport services meet the needs of the Community. There is no majority in favour of promoting bicycles, a safety audit or more warning signs.

Key for pie charts:


Strongly disagree

Disagree

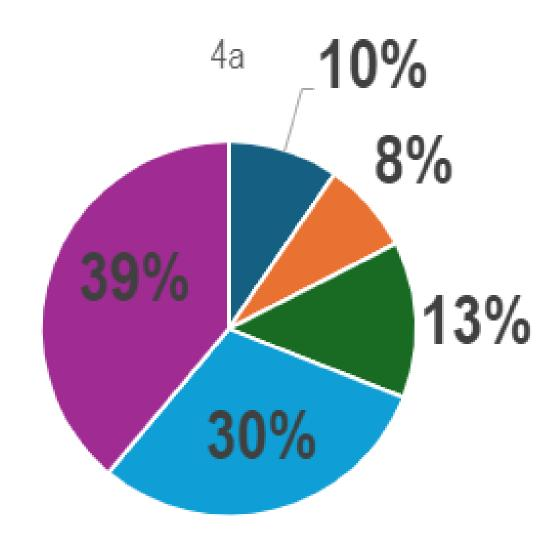
Neutral

Agree

Strongly agree

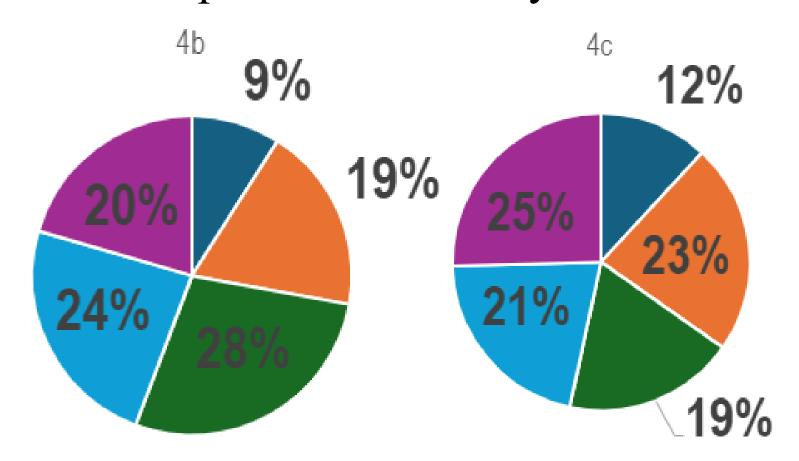


We asked: Do you support the new 20 mph limit? You said:

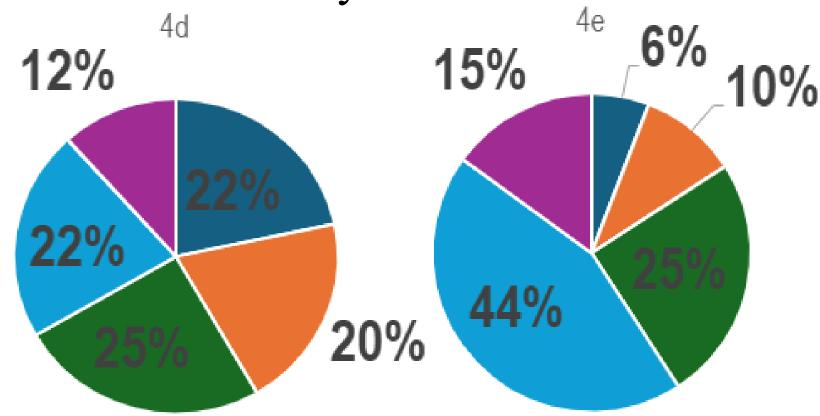


We asked: (4b) Should bicycle usage (esp with electric and hire bikes) be promoted?

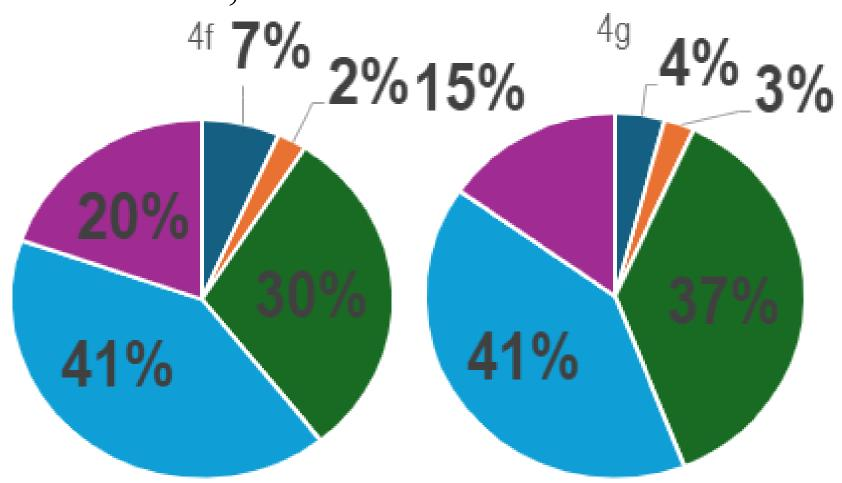
(4c) Should a safety survey/audit be undertaken in the interests of both pedestrians and cyclists? You said:



We asked: (4d) Given the dangerous nature of our roads, are more warning signs required? (4e) Does the combination of buses, the Community minibus and the ferries meet the public transport needs of the Community? You said:



We asked: (4f) Are a shelter and bench needed at the bus stop at the top of the road to St Just Church? (4g) Is a full bus stop is needed on the west side of the road at Halwatha, St Mawes? You said:



STAGE 2

Bus Stops

Stage 1 gives a clear mandate for the Halwatha and St Just bus stops: this will be taken up with the relevant authorities.

Proposal 1 - Off road, traffic free cycle path St Mawes - St Just

Following South West Water's work last year, we believe such a cycle path may be feasible. Would you support this?

Proposal 2 -Better footpath signage St Just-St Mawes

Recognised as one of the most beautiful walks in the county, unless you know it, this footpath is hard to follow. Do you support better signage?

Proposal 3 – Evening Minibus St Just - St Mawes

Despite the view that existing transport meets
Community needs, there is no public transport
between the villages after 7pm. Is there support for
one of the Community Minibuses to run between St
Just & St Mawes in the evenings?